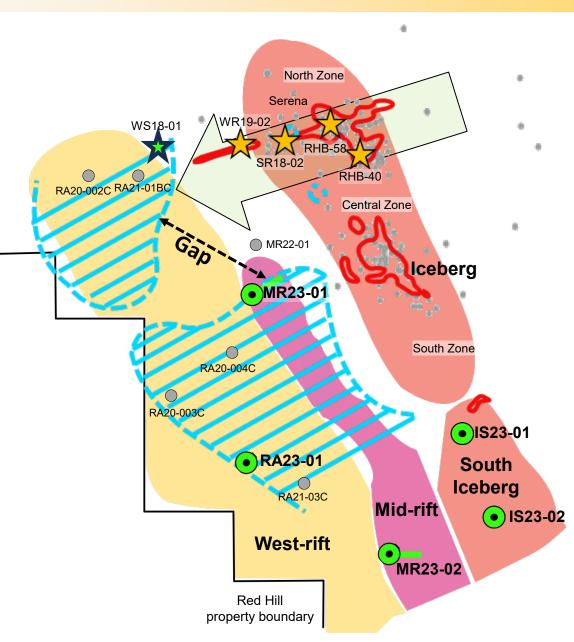
2023 drill target plan map

Nu Legacy Gold

"Deep drilling in West-rift and CSAMT surveys supported projection of 'thick' favorable Dw5 horizons into the Mid-rift target...

Proximity of high-grade in the north Iceberg supports projection into Mid-rift target/s"

Goldrush 2018, footprint for comparison
4.0 km





- Au occurrences, 0.10 ppm cutoff, ≥ 5 g/t Au
- Dw5 thickness 50-200 m, west of Iceberg
- Existing drill hole (includes precollars and shallow holes)
- 対 High grade hits
- Phase 1 proposed drill site

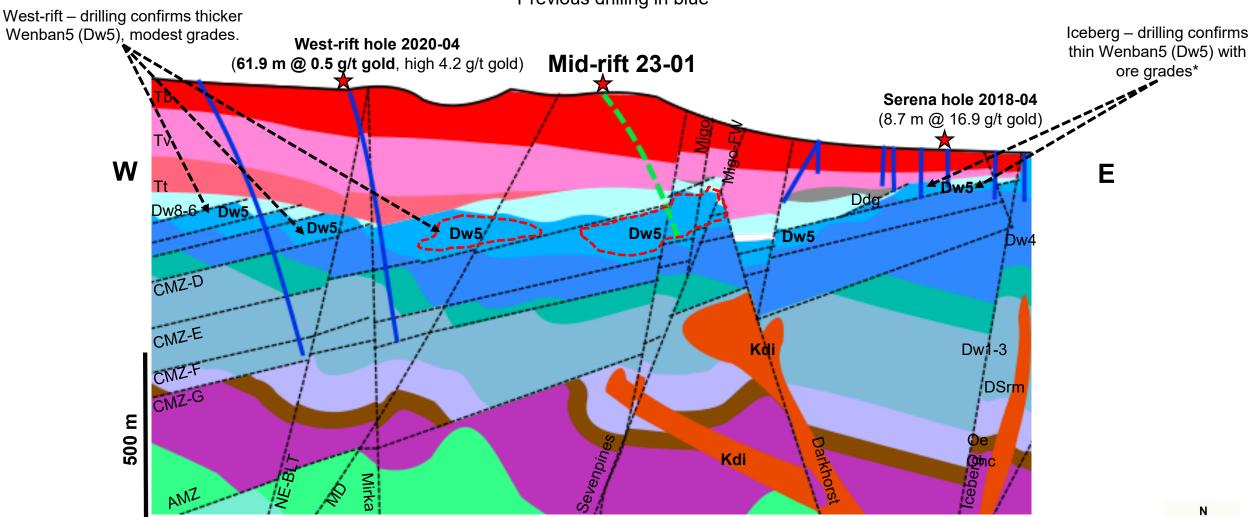


0 km



Proposed Mid-rift drill hole (dashed green) with target zones in dashed red.

Previous drilling in blue



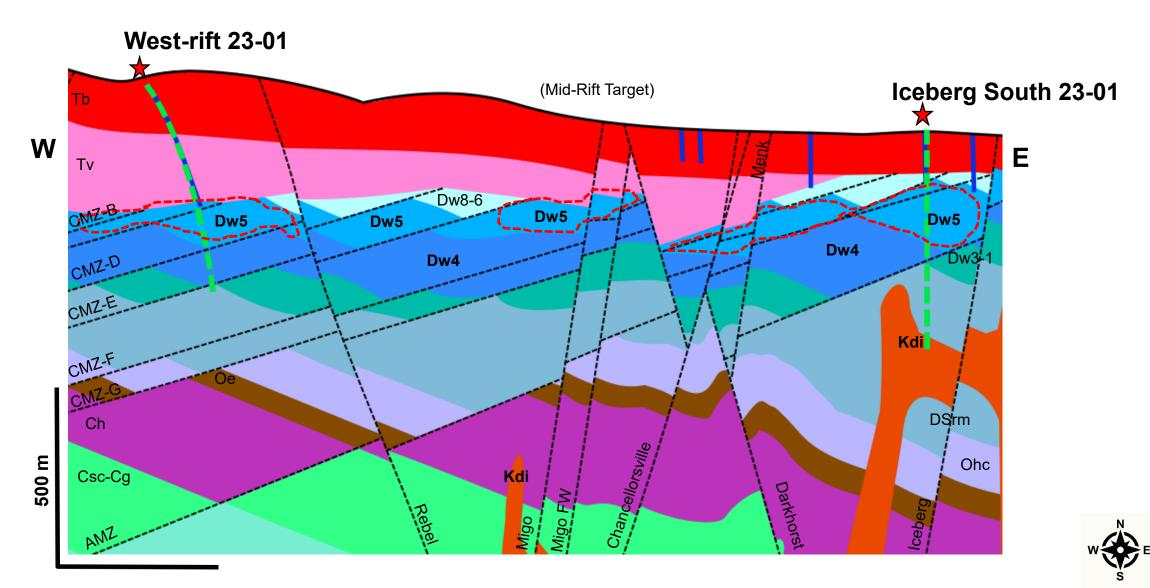
^{*} Mineralized material/deposits that are not mineral reserves do not have demonstrated economic viability, are considered too speculative geologically to have the economic considerations applied to them, and may be materially affected by environmental, permitting, legal, title, socio[1]political, marketing, and other relevant issues.".



NUG: TSXV | NULGF: OTC



Proposed West-rift and South Iceberg drill holes (dashed green) with target zones in dashed red.





NUG: TSXV | NULGF: OTC



Proposed Mid-rift and South Iceberg drill holes (dashed green) with target zones in dashed red.

Previous drilling in blue

