NuLegacy Gold Corporation

Cortez Trend, Nevada <sup>1</sup>

~ Plan Maps & Sections through the Iceberg Gold Deposit ~ Cortez Trend, Nevada



# The Iceberg gold deposit

~ Plan maps and sections, April, 2014 ~

#### Slide #

- 2. Index
- 3. The stratigraphy of the Iceberg and the Goldrush.
- 4. Plan map Gold in the overlying volcanics.
- 5. Plan map Gold in the 'contact zone'.
- 6. Plan map of first 15 holes proposed for drilling in 2014
- 7. Plan map the sections and holes presented in compilation.
- 8. 1<sup>st.</sup> N-S longitudinal section through Central Zone.
- 9. 2<sup>nd.</sup> N-S longitudinal section through Central Zone.
- 10. 3<sup>rd</sup>. N-S longitudinal section through Central Zone.
- 11. 1<sup>st.</sup> cross-section through Central Zone.
- 12. 2<sup>nd.</sup> cross-section through Central Zone.
- 13. 3<sup>rd.</sup> cross-section through Central Zone.
- 14. 4<sup>th.</sup> cross-section through Central Zone.
- 15. N-S longitudinal section through North Zone.
- 16. 1<sup>st.</sup> cross sections through North Zone.
- 17. 2<sup>nd.</sup> cross sections through North Zone.
- 18. Assay table for all the holes in the presented sections.

All scientific and technical information contained in this presentation has been reviewed and approved by Dr. Roger C. Steininger, CPG 7417, NuLegacy's Chief Operating Officer and a "qualified person" as defined under Canadian National Instrument 43-101, *Standards of Disclosure for Mineral Projects.* 



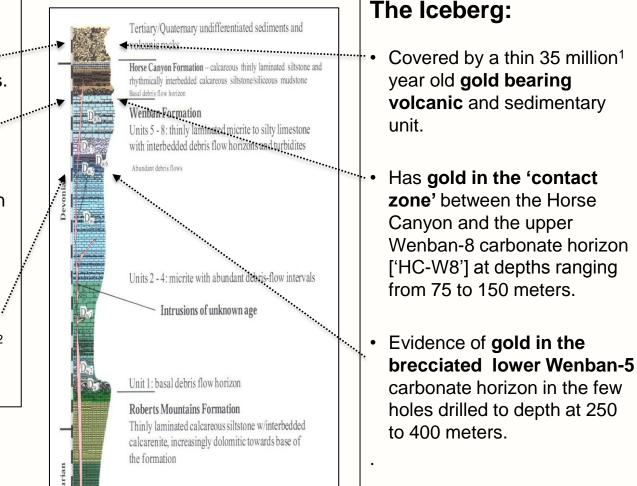
"Hunting elephants in Nevada"

# Stratigraphy of Carlin systems in the Cortez Trend

Creel and Bradley, Barrick Gold, 2013

#### The Goldrush:

- Covered by a thick layer of barren gravels and volcanics.
- Has gold in the 'contact zone' between the Horse Canyon and the upper Wenban-8 carbonate horizon ['HC-W8'] at depths ranging from 200 to 300 meters
- Bulk of the higher grade gold is in the brecciated lower Wenban-5 carbonate<sup>2</sup> horizon at depths ranging from 300 to 750 meters.





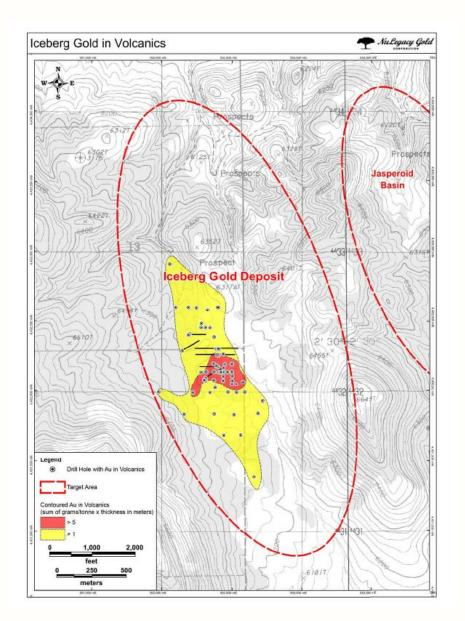
<sup>1</sup> The entire carbonate stratigraphic sequence is of Devonian age. <sup>2</sup> As reported in Barrick Gold's Thayer Lindsay presentation March 4, 2014

NUG: TSXV NULGF: OTC

3

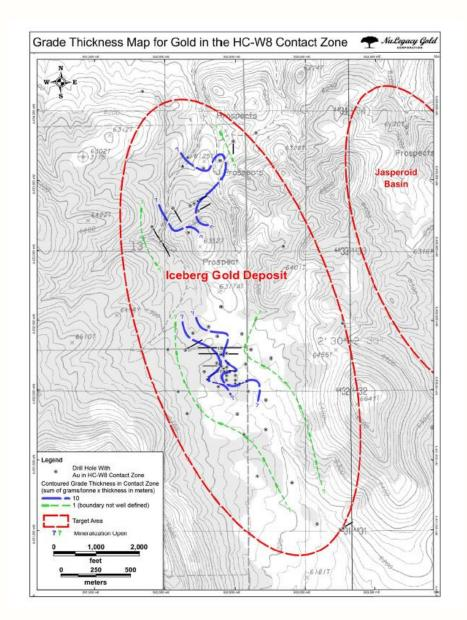


### Gold in the partially overlying volcanics



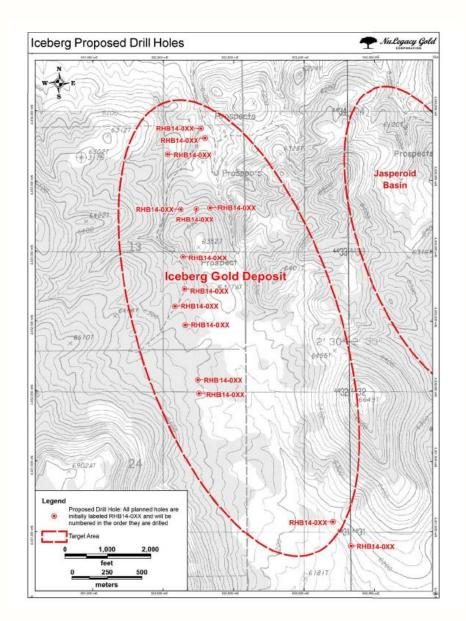


#### Gold in the contact zone of Horse Canyon & Wenban 8





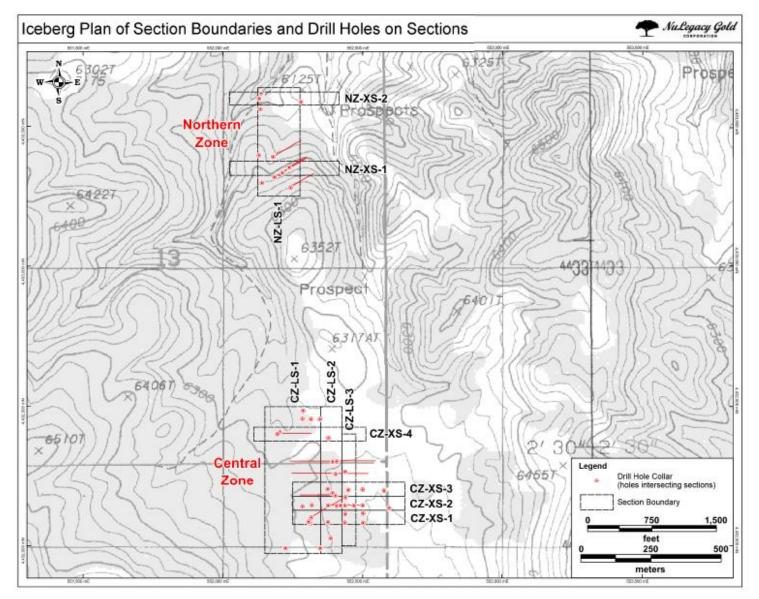
## First 15 holes proposed to drill in 2014



NuLegacy Gold Corporation

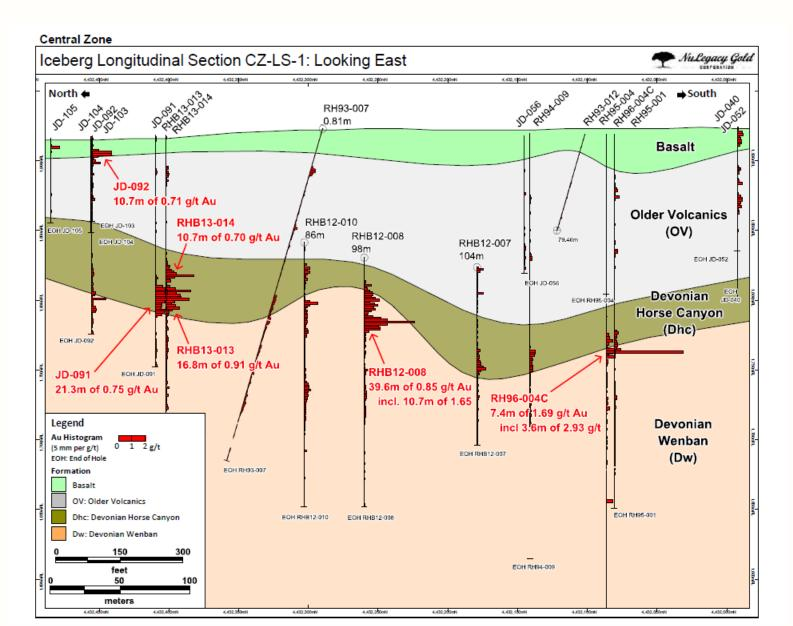
### Plan map of the sections in this presentation

~ showing the holes included in the sections~



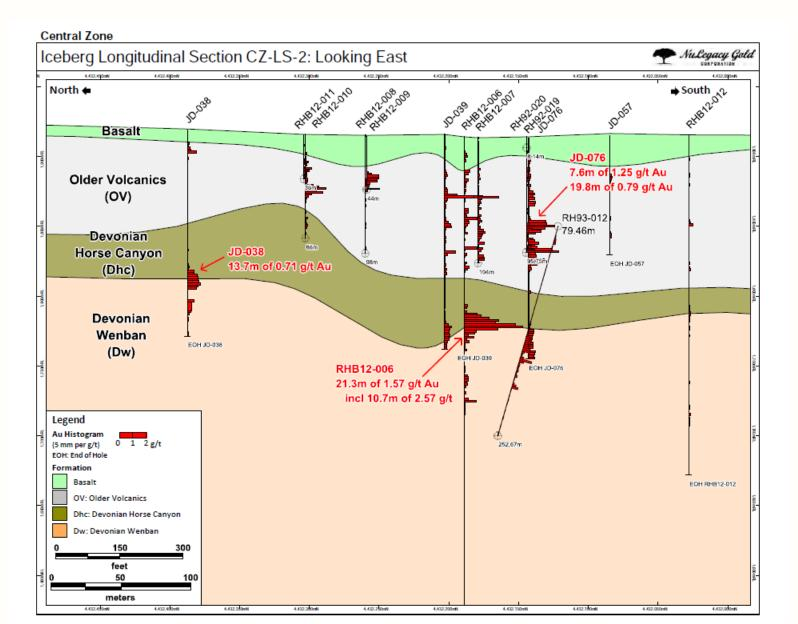
NuLegacy Gold Corporation

## 1<sup>st.</sup> N-S longitudinal section through Central Zone



NuLegacy Gold Corporation

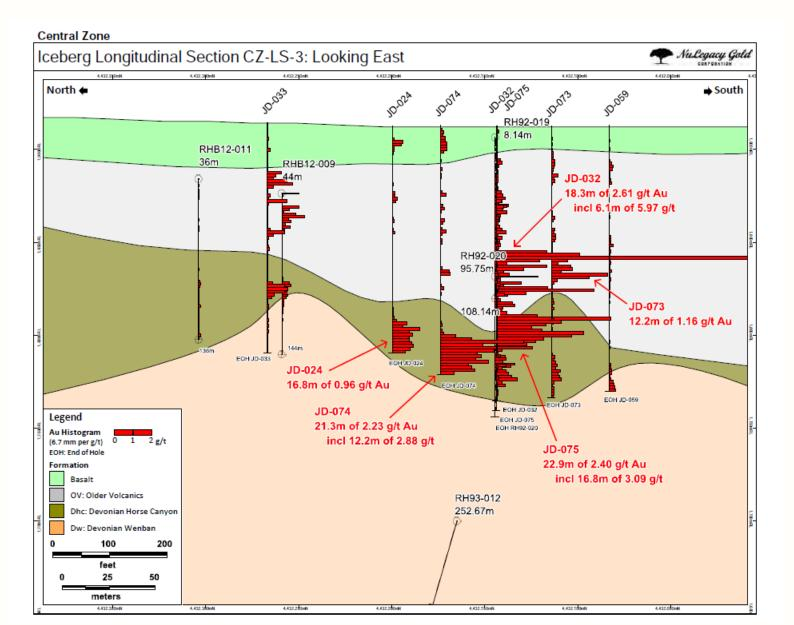
## 2<sup>nd.</sup> N-S longitudinal section through Central Zone



NuLegacy Gold Corporation

Cortez Trend, Nevada<sup>10</sup>

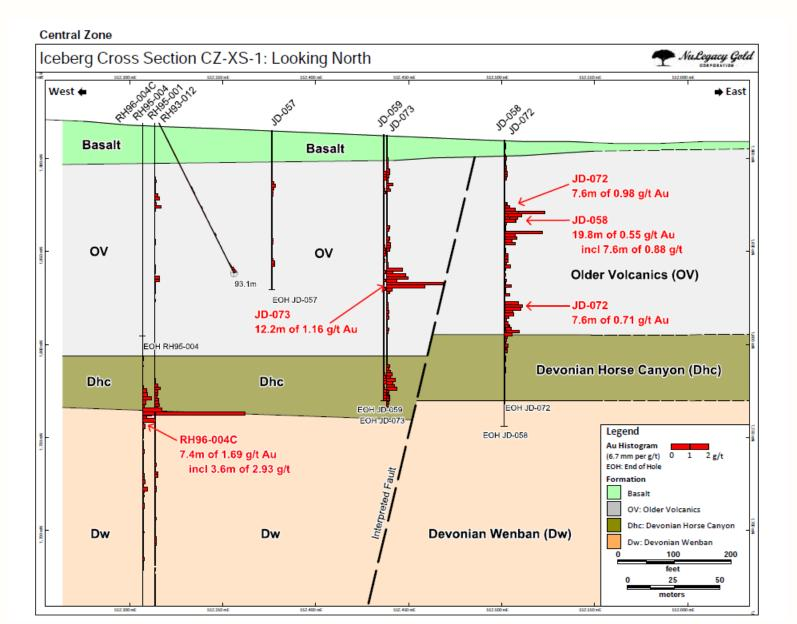
## 3<sup>rd.</sup> N-S longitudinal section through Central Zone





Cortez Trend, Nevada <sup>11</sup>

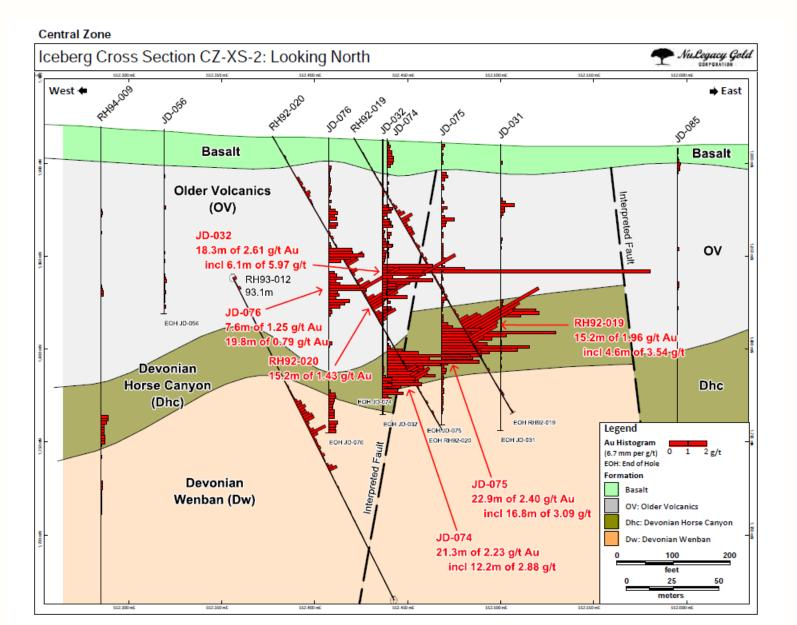
### 1<sup>st.</sup> cross-section through Central Zone





Cortez Trend, Nevada 12

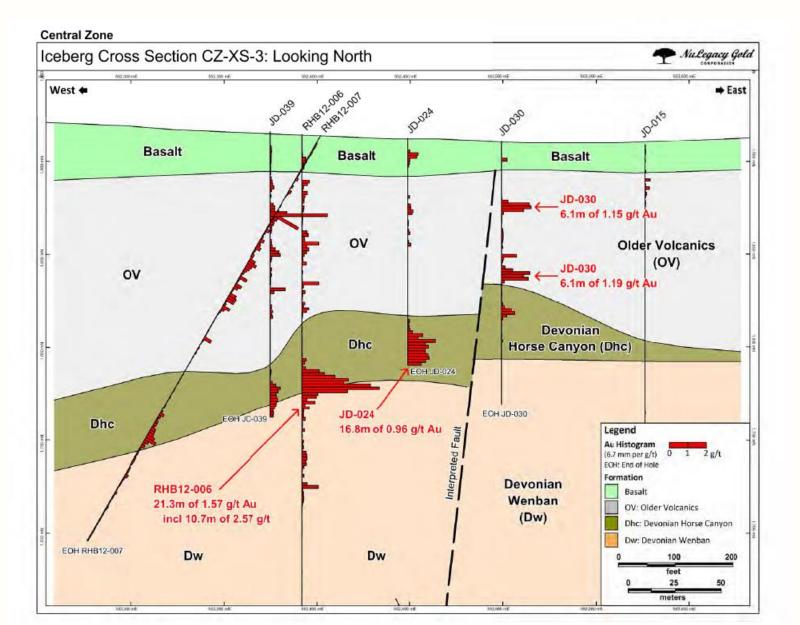
### 2<sup>nd.</sup> cross-section through Central Zone





Cortez Trend, Nevada <sup>13</sup>

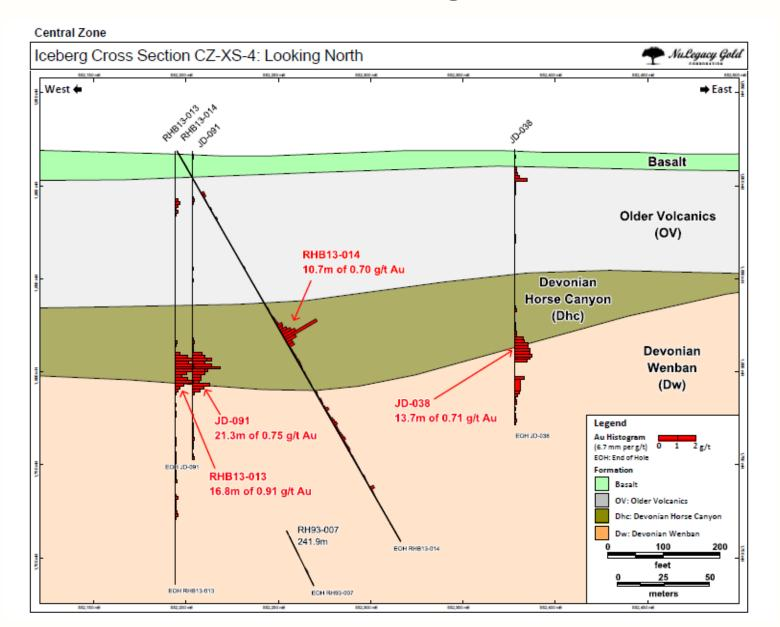
## 3<sup>rd.</sup> cross-section through Central Zone





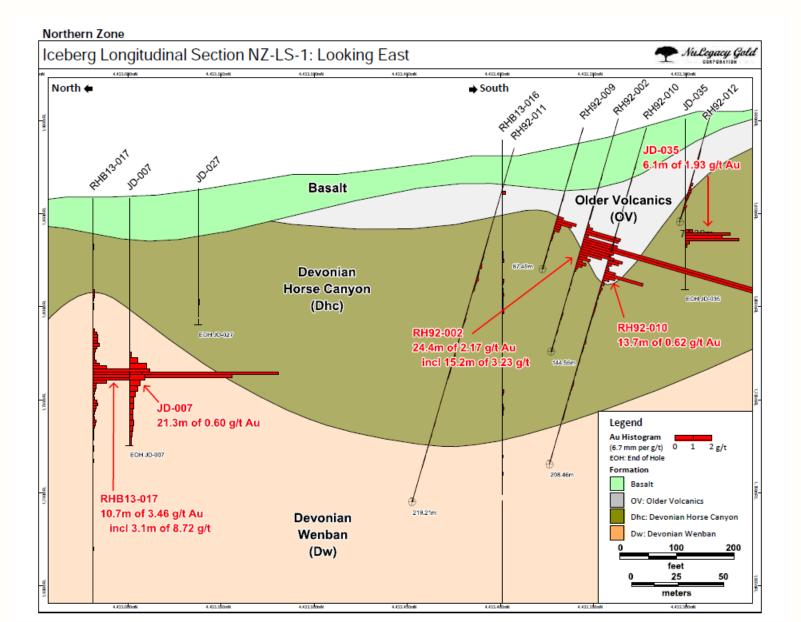
Cortez Trend, Nevada 14

## 4<sup>th.</sup> cross-section through Central Zone





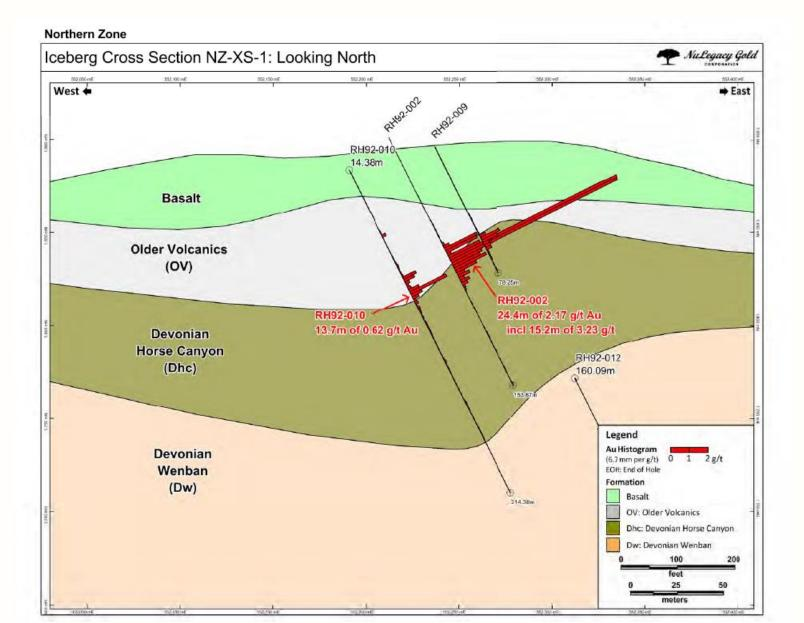
## Longitudinal- section through North Zone





Cortez Trend, Nevada 16

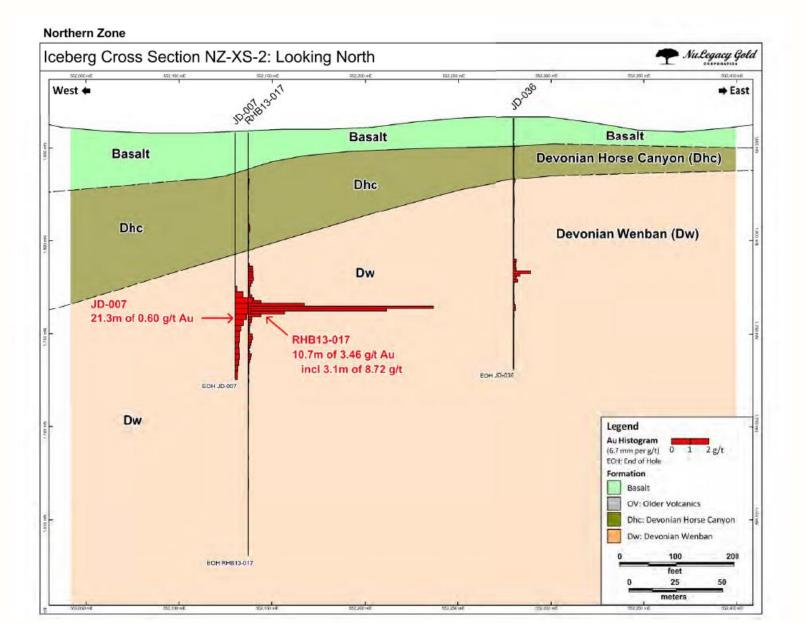
### 1<sup>st.</sup> cross-section through North Zone





Cortez Trend, Nevada 17

## 2<sup>nd.</sup> cross-section through North Zone





### Summary table of assays presented in the sections

#### Summary Table of Assays Presented in Long and Cross Sections

Hole ID	From	То	Length	Grade
	(m)	(m)	(m)	(g/t Au)
	~ Select	ed Drill Resu	ts ~	
Iceberg Northern	Zone (350m	Strike)		
RHB13-017	88.39	99.06	10.67	3.46
including	91.44	97.54	6.1	5.62
RH92-002*	67.06	91.44	24.38	2.17
including	68.58	83.82	15.24	3.23
Iceberg Central Zo	one (750m St	rike)		
RHB12-006	126.49	147.83	21.34	1.57
including	128.02	138.68	10.66	2.57
RHB12-008	120.40	160.02	39.62	0.85
including	147.83	158.5	10.67	1.65
RH96-004C*	153.38	160.72	7.35	1.69
including	153.38	156.97	3.59	2.93
RH92-019*	112.78	128.02	15.24	1.96
including	118.87	123.44	4.57	3.54
JD-075*	97.54	120.4	22.86	2.40
including	100.58	117.35	16.77	3.09
JD-074*	112.78	134.11	21.33	2.23
including	115.82	128.02	12.2	2.88
JD-073*	71.63	83.82	12.19	1.16
JD-058*	36.58	56.39	19.81	0.55
including	48.77	56.39	7.62	0.88
JD-032*	67.06	85.34	18.28	2.61
including	67.06	73.15	6.09	5.97
JD-024*	105.16	121.92	16.76	0.96

NB. The foregoing intercepts are not necessarily true widths as there is insufficient data at this time with respect to the shape of mineralization to calculate its true orientation in space.

NuLegacy's drill hole samples were analyzed for gold by American Assay Labs. of Sparks, NV. Sufficient commercially prepared standards, blanks, and duplicates were inserted to assure quality analytical results. Data verification of the analytical results included a statistical analysis of the duplicates, standards and blanks that must pass certain parameters for acceptance to ensure accurate and verifiable results.

\*Historical assays have not been confirmed and should not be relied upon. They are presented to provide an indication of the possible extent of the gold mineralization in the lceberg deposit and a guide to future exploration.

NuLegacy Gold Corporation

Cortez Trend, Nevada 19

# **Communication Co-ordinates**

Albert Matter, Chairman James Anderson, CEO Roger Steininger, COO Chad Williams, Advisor albert@nuggold.com james@nuggold.com roger@nuggold.com chadw@rogers.com

#### Other Contact Info:

Admin. Susan Tessman Investor Relations: susan@nuggold.com info@nuggold.com

#### **Operations Office:**

5450 Riggins Court Suite 1B Reno, Nevada 89502

#### Finance & Admin Office:

355 Burrard St. Suite 1000 Vancouver, BC. V6C-2G8 Phone: 604-638-4959 Fax: 604-909-1710 www.nulegacygold.com

